

Park Rules

- Liability Use caution during your activities; usage is at your own risk.
- Access Park will be open from dawn to dusk except registered campers.
- Rules & Regulations The following activities are prohibited on park
 property, except where special approval has been granted by permit from
 Osceola County or in specific designated areas: hunting, swimming, waste
 disposal, discharging firearms, fireworks, destruction of property, introduction
 or collection of plants or animals, feeding or disturbing wildlife, alcoholic
 beverages, sales or concessions and other uses not specifically referenced.
- For camping information please contact (407) 742-0200 or for camping registration please visit: https://apm.activecommunities.com/osceolaparks

For your safety and the protection of habitat, stay on the designated trails.

All other inquires call (407) 742-0200 or scan the QR code to visit our website at www.osceola.org

Makinson Island is located on Lake Tohopekaliga (Lake Toho).


<u>Docking Coordinates:</u> 28°14'51.94"N / 81°24'39.58"W





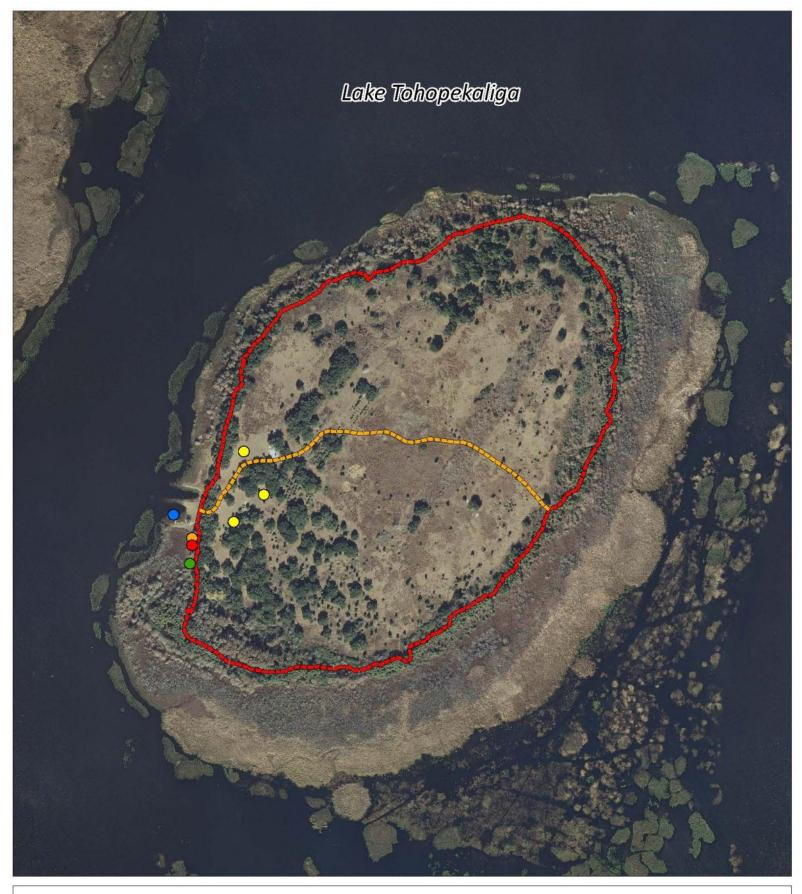
Makinson Island


Conservation Area



Osceola County Parks

1 Courthouse Square • Kissimmee, FL 34741





Map Produced By Osceola County Community Development Geographic Information Systems Section

600 800

In Partnership with...



Florida Fish & Wildlife Conservation Commission



Trust for Public Land

Legend





Cross Island Trail



Boat Dock



Trail Head



Camping Area Picnic Pavilion



Restroom

