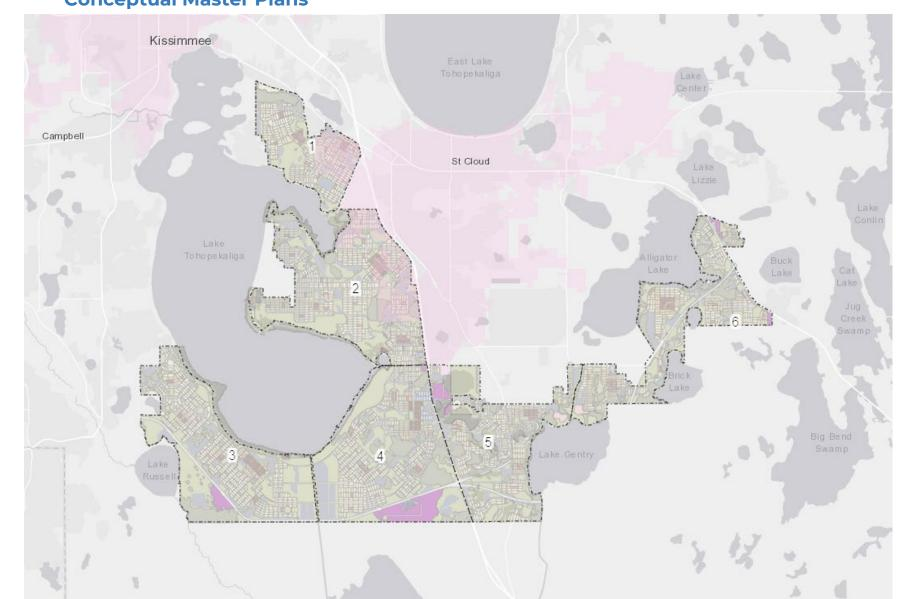


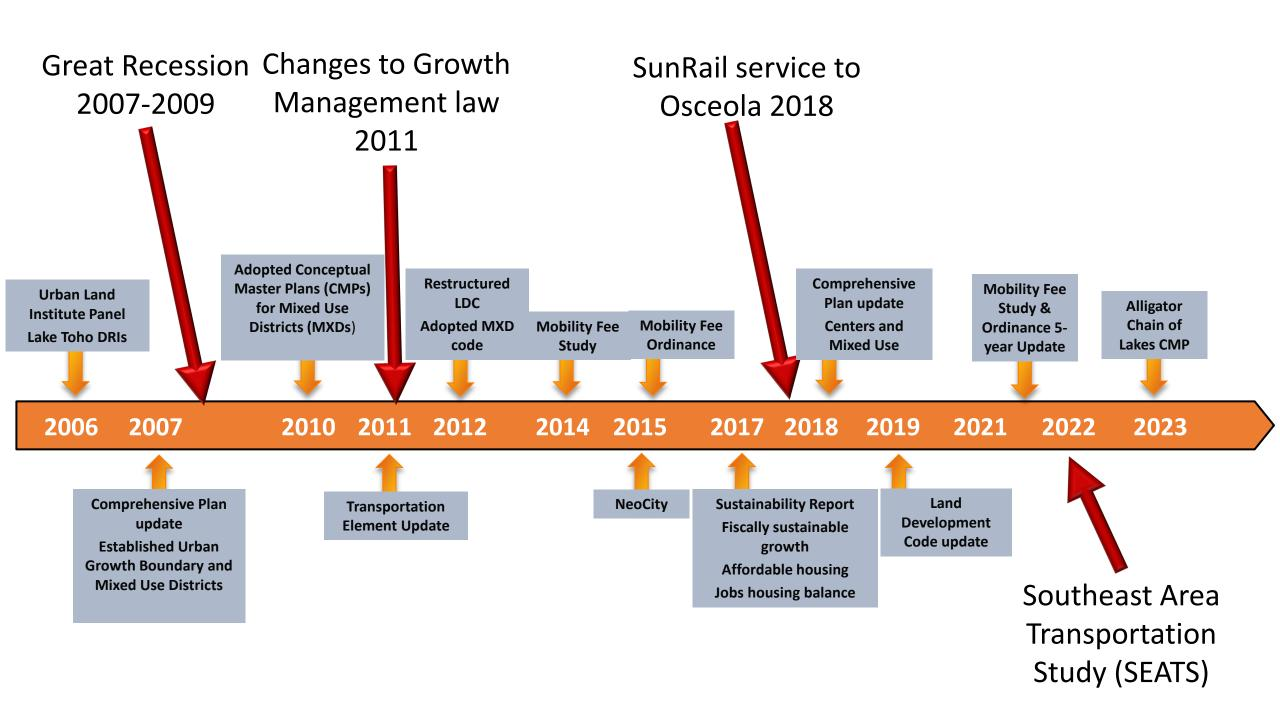
Osceola Transportation

Southeast Area Transportation Study – SEATS

MXD History Conceptual Master Plans









Urban Advantage



Urban Advantage



Urban Advantage



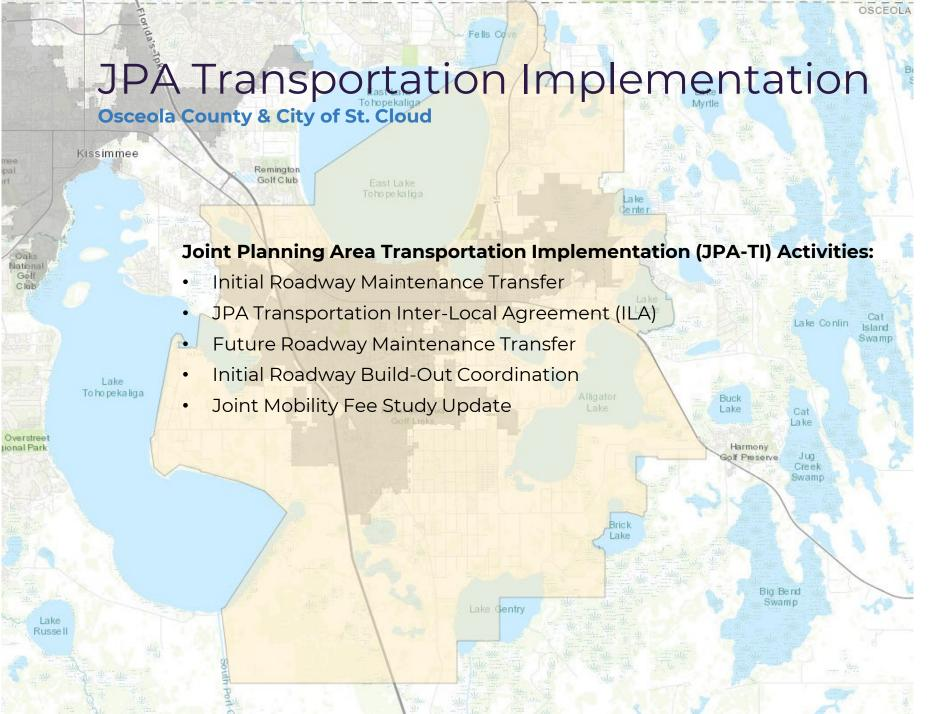
Urban Advantage



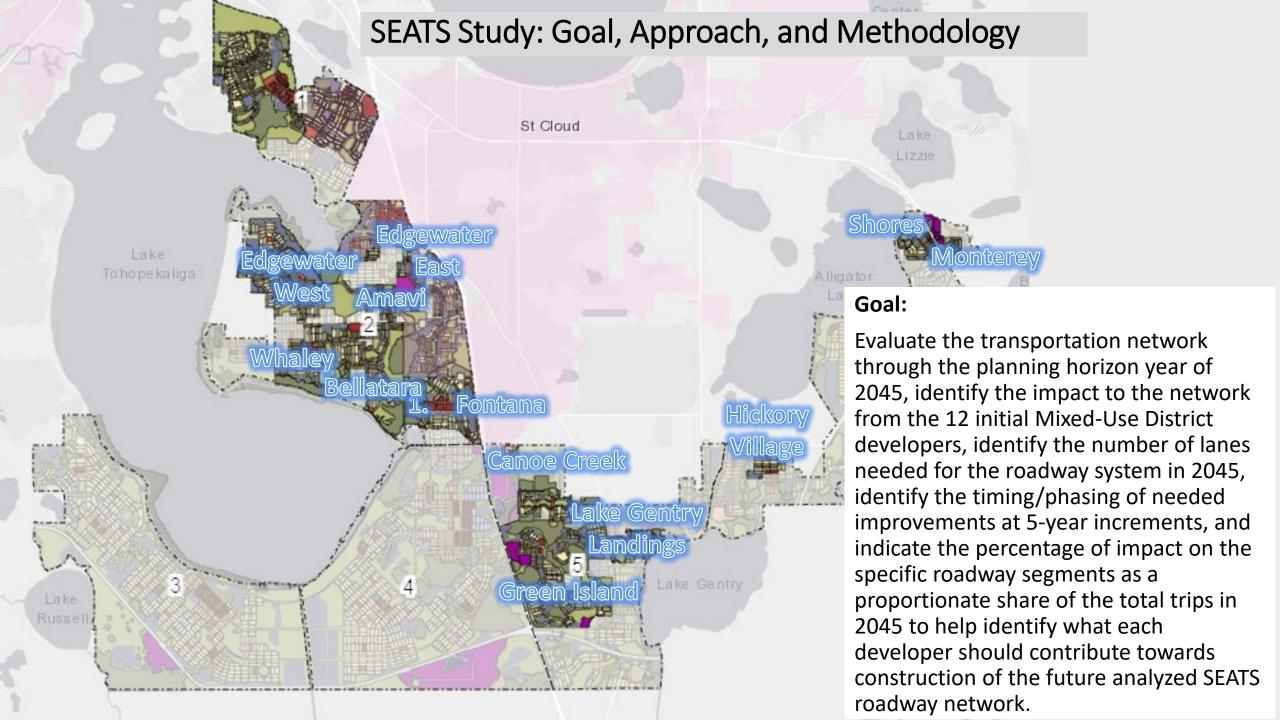
Urban Advantage

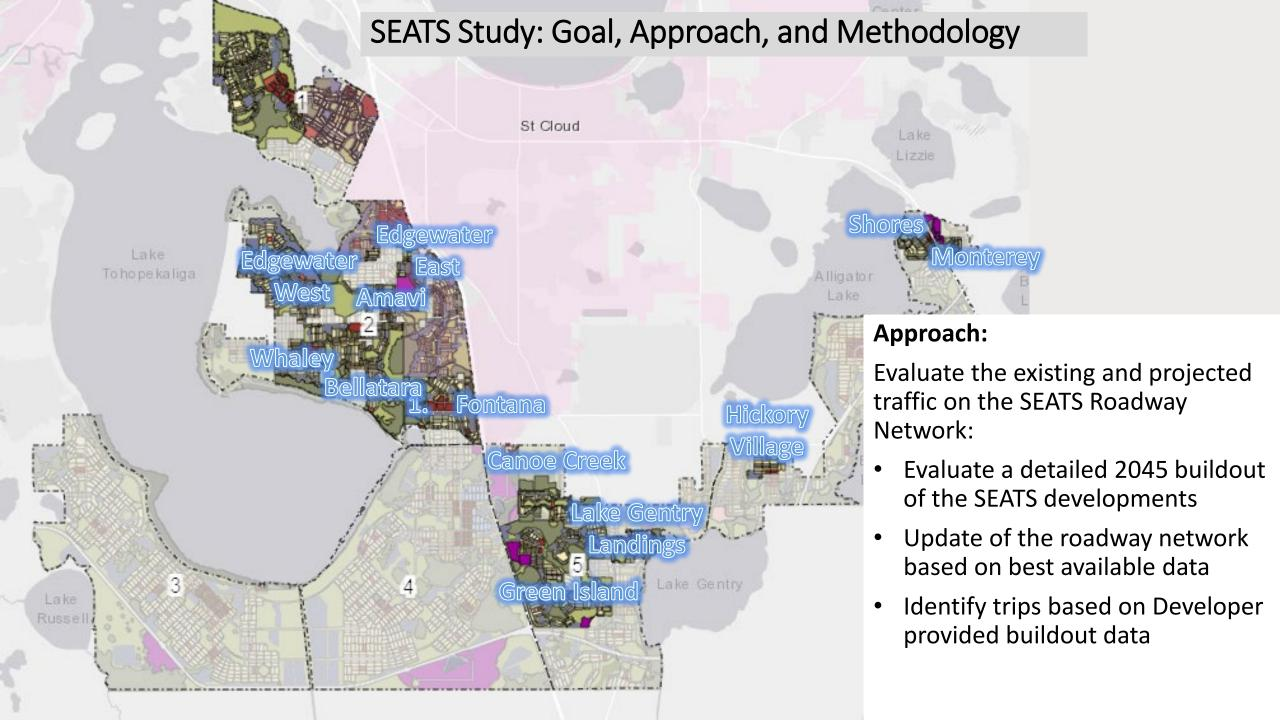


Urban Advantage

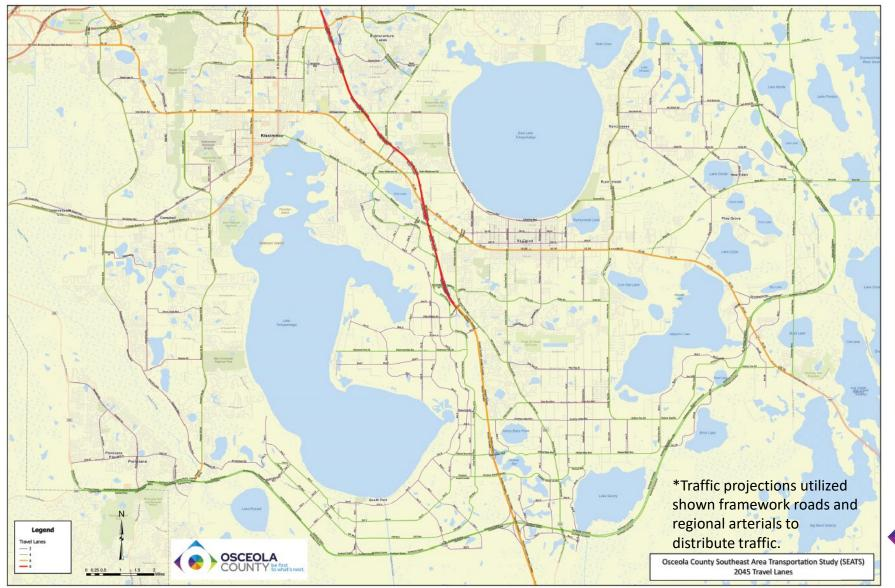








SEATS Roadway Network Map Southeast Area Transportation Study - SEATS







SEATS Traffic Volumes (Sample Corridor)

Southeast Area Transportation Study – SEATS

					TRIPS	
<u>Segment</u>	Current No. of Lanes	2045 No. of Lanes	Current Traffic	Other Development Traffic	Development Traffic	Total Volume
Kissimmee Park Road						
End of Roadway to Ave O	2	4	1,254	6,023	996	8,273
Ave O to Ave Q	2	4	2,513	8,105	6,012	16,630
Ave Q to Ave D	2	4	2,513	10,779	7,479	20,771
Ave D to Ave G	2	4	2,513	19,642	18,387	40,542
Ave G to Cross Prairie Pkwy	2	4	2,513	20,726	19,785	43,024





Goal: Understand roadway improvement priorities.

Approach:

Evaluate the roadway segment needs for five-year intervals based on the:

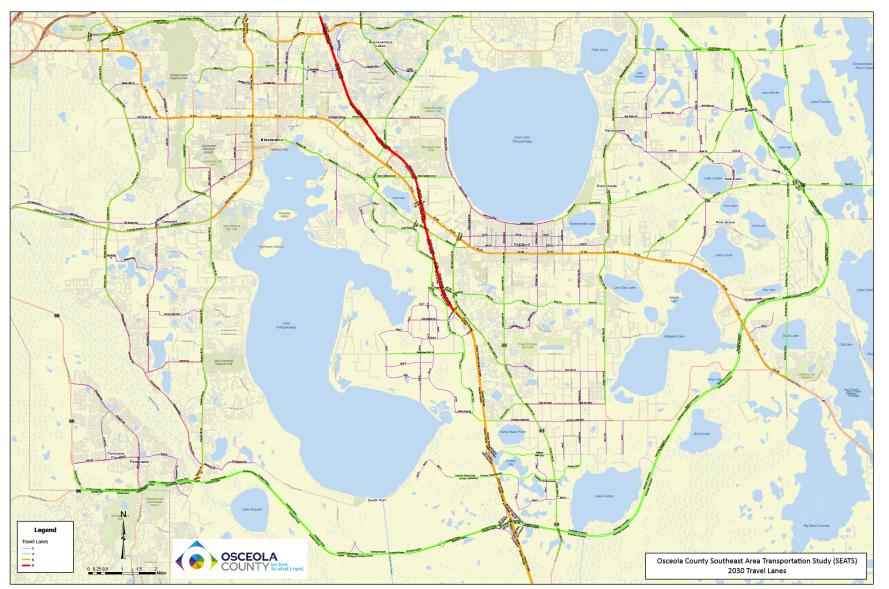
- 1. Detailed buildout/phasing plans of the SEATS developments
- 2. Estimated roadway segment traffic operations (i.e. Level of Service, volume to capacity ratio)
- 3. Expected travel patterns

Detailed Methodology:

- Developed roadway segment analysis spreadsheet based on the expected roadway characteristics for sensitivity analysis
- Developed year 2030, 2035, 2040, and 2045 modeling scenarios (socio-economic data and roadway network), using the approved Osceola 2045 SEATS travel demand model
- Analyzed the preliminary roadway segment performance for year 2030, 2035, 2040, and 2045
- Evaluated the roadway segment needs for the corresponding year, adjusted the roadway network as needed and re-run the travel demand model scenario

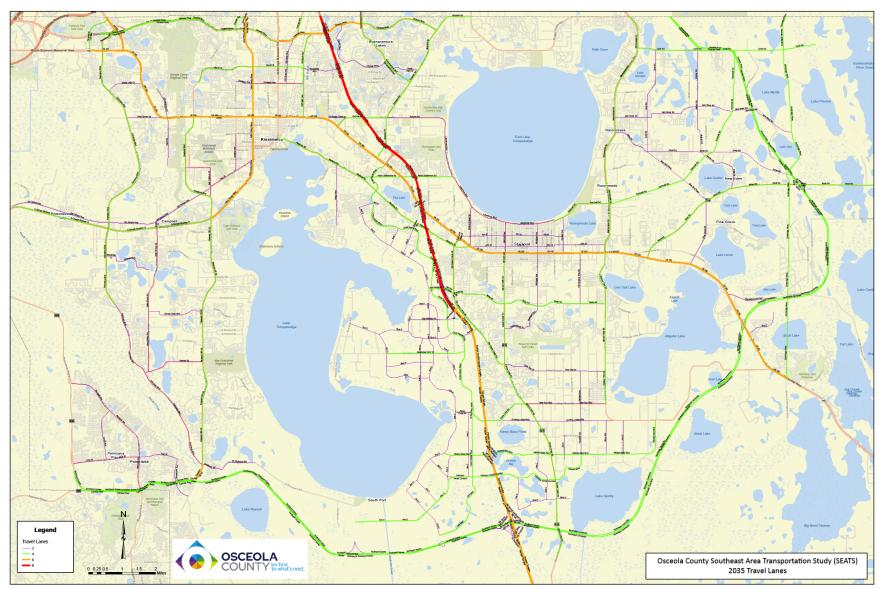


SEATS Roadway Phasing Plan 2030 Map Southeast Area Transportation Study - SEATS



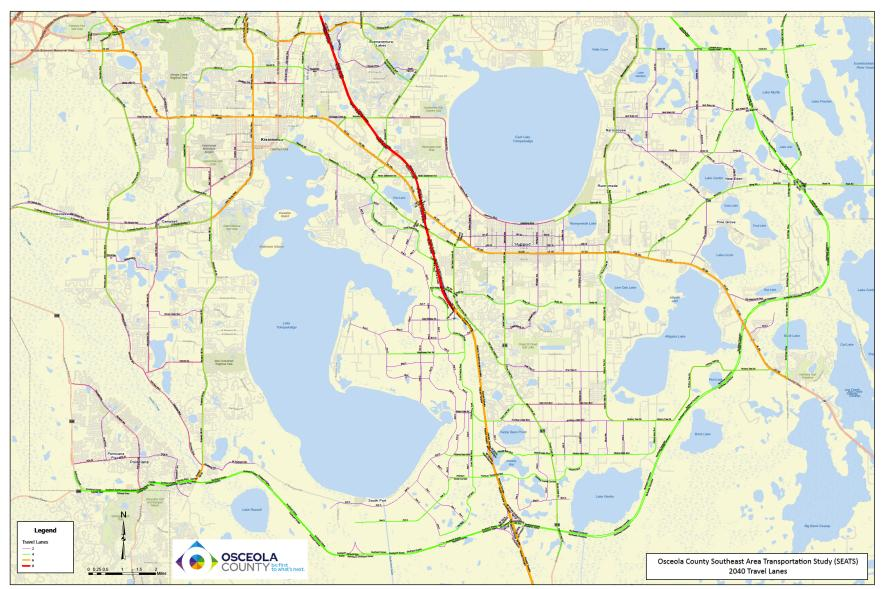


SEATS Roadway Phasing Plan 2035 Map Southeast Area Transportation Study - SEATS



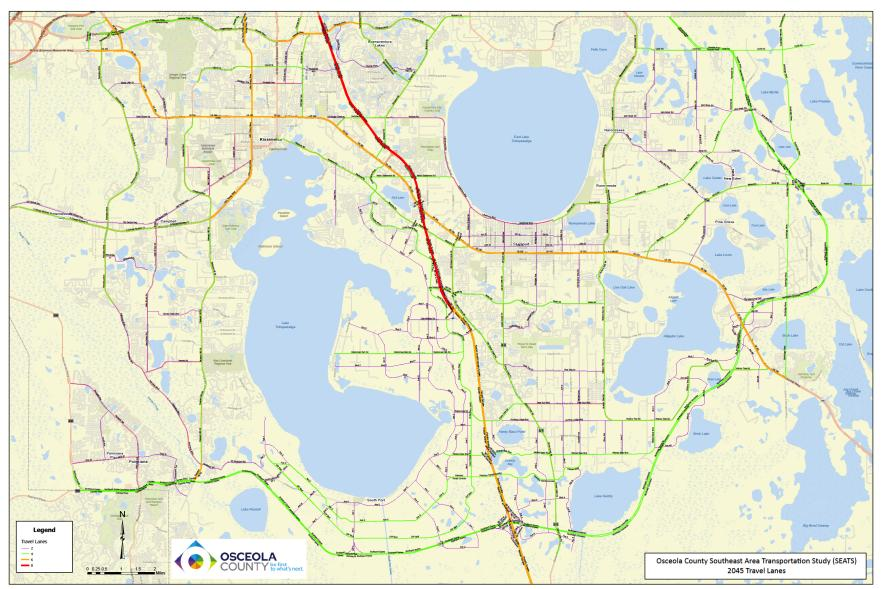


SEATS Roadway Phasing Plan 2040 Map Southeast Area Transportation Study - SEATS





SEATS Roadway Phasing Plan 2045 Map Southeast Area Transportation Study - SEATS







- Compile and summarize comments from the Community Open House for consideration.
- Finalize the SEATS analysis and related Phasing Plan.
- Present to the Osceola County Board of County Commissioners (Planned for April 17th).
- Present to the City of St. Cloud City Council (Planned for April 27th).
- Coordinate with the 12 developers to draft Agreements addressing how each will contribute to the needed improvements to offset their development's impacts on future traffic.
- Continue coordinating with the City of St. Cloud for the JPA Transportation Implementation activities.

Be first to what's next.

A ...

Steven Kane, P.E.
Transportation & Transit Director
Transportation and Transit
Osceola County Government

1 Courthouse Square, Suite 3100 Kissimmee, FL 34741

407-742-0513 Steven.Kane@osceola.org Be first to what's next.



Joshua DeVries, AICP
Director of Transportation Planning
Transportation and Transit
Osceola County Government

1 Courthouse Square, Suite 3100 Kissimmee, FL 34741

407-742-7813
Joshua.DeVries@osceola.org



